

CITY OF CLARE PARKS

BROOKWOOD ATHLETIC COMPLEX کہ (ثم) الجا A

1629 Woodlawn

Location: Ann Arbor Trail, west side of town

Size: 29.4 acres total, 8.8 acres owned/operated by the city

- Imagination Gateway Playground
- 6 Tennis courts
- One football field, bleachers, concessions
- One ¼ mile track
- One baseball field with practice cages, dugouts, bleachers
- One softball field with practice cages, dugouts, bleachers
- One adult softball field with lights
- One full size soccer field with two goals
- Locker rooms for home and away teams
- Public rest room facilities

Concession stand

CLARE MEMORIAL PARK (CITY PARK) A

201 W. Fifth Street

Location: Southwest corner of Beech and West 5th Street, across from city hall

Size: .8 acre

- Gazebo 27' diameter
- Picnic tables, grill, benches, and water fountain

SHAMROCK PARK

$[\mathbf{A}]$

221 Wilcox Parkway / 231 Wilcox Parkway Location: South shore of Lake Shamrock, just east of McEwan Street

Size: 9.8 acres

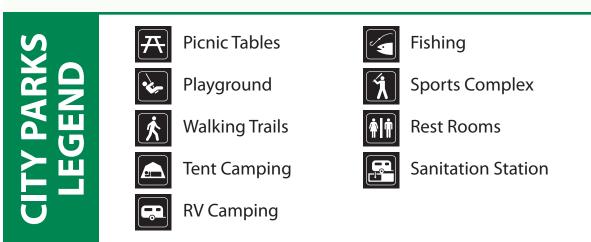
- One lighted Little League baseball diamond with bleachers, concession stand
- Large pavilion 120' x 60'
- Medium pavilion 48' x 24'
- Restroom facility
- New playground equipment area with benches plus other playground equipment around the park
- Picnic tables, grills, storage building
- Fishing access to Shamrock Lake (62 acres)

Ice-skating rink (seasonal) **STAMINA STADIUM SPORT PARK**

820 Schoolcrest Avenue

Location: East end of Schoolcrest Drive Size: 13.2 acres

- 4 fenced baseball / softball diamonds
- 1 fenced T-ball field
- Concession, storage, rest room building, bleachers
- Batting cages
- Adjacent to McIreland Nature Trail



Please note: Overnight camping is prohibited in all Clare City parks except for Pettit Park. Curfew in all parks is 10 p.m. Alcohol is prohibited in all city parks. Contact Clare City Hall at (989) 386-7541.

MCIRELAND NATURE TRAILS K

Location: Adjacent to Stamina Stadium Size: .5 mile

- Bridges over Tobacco River drainage
- Several benches for wildlife viewing opportunities

MAPLE STREET PARK



Location: Corner of Maple and Third Street

- Features playground equipment
- Simulated rock climbing wall

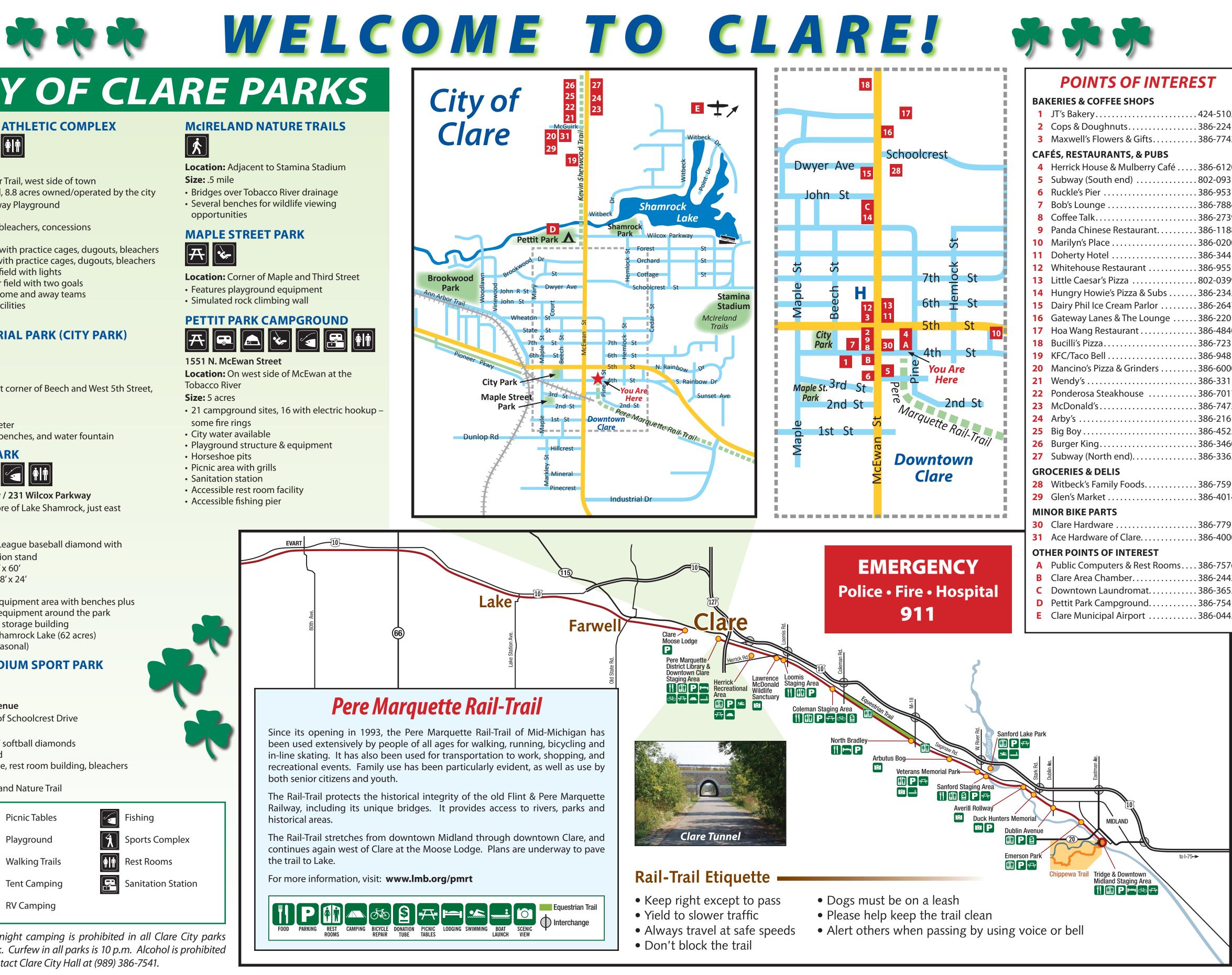


1551 N. McEwan Street

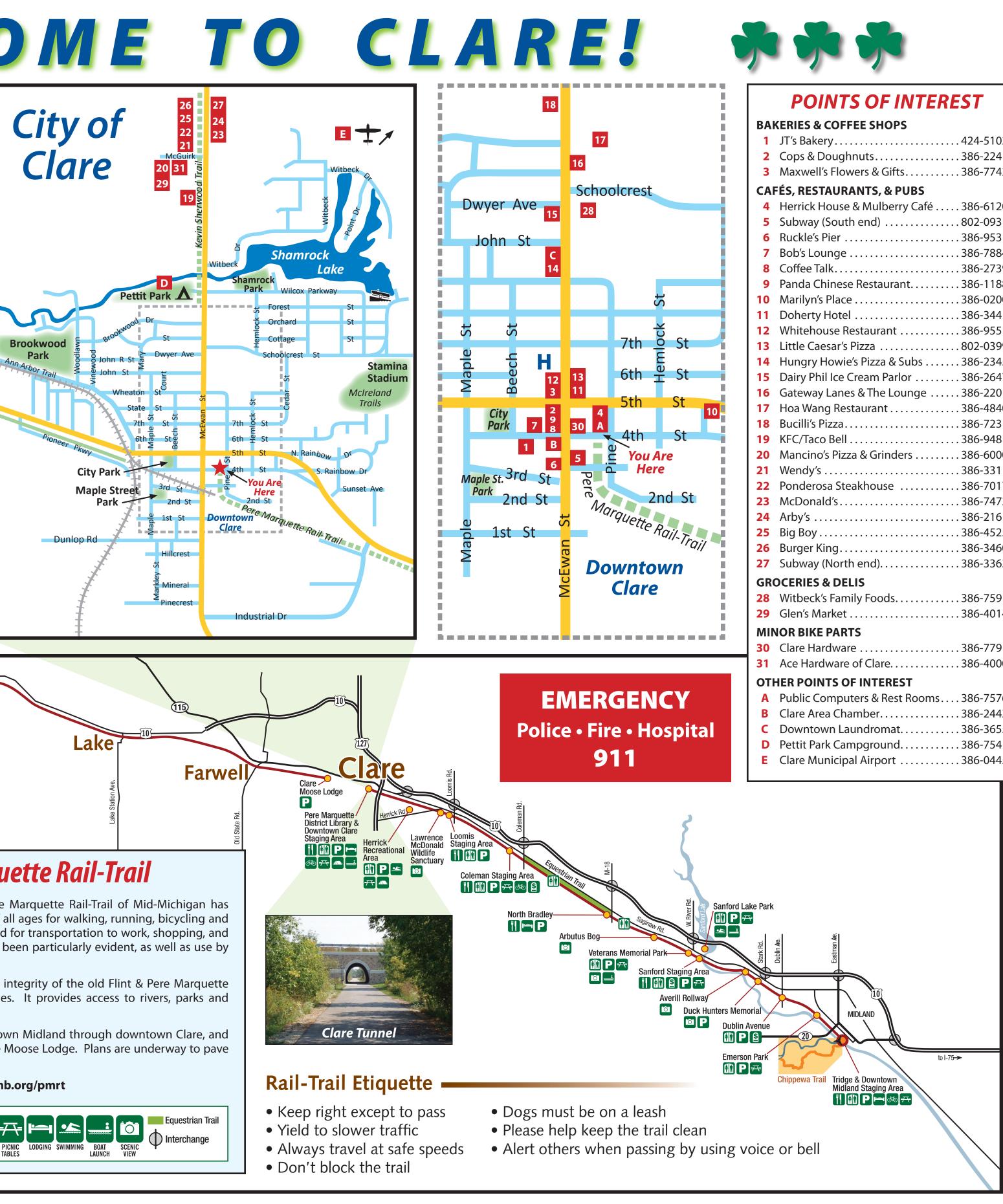
Location: On west side of McEwan at the **Tobacco River**

Size: 5 acres

- 21 campground sites, 16 with electric hookup some fire rings
- City water available
- Horseshoe pits
- Picnic area with grills
- Sanitation station
- Accessible rest room facility
- Accessible fishing pier









| F INTEREST |
|----------------------|
| HOPS |
| |
| |
| Gifts |
| , & PUBS |
| lberry Café 386-6120 |
|) 802-0931 |
| |
| |
| |
| aurant |
| |
| |
| rant |
| |
| za & Subs 386-2345 |
| Parlor |
| e Lounge 386-2201 |
| nt |
| |
| |
| rinders |
| |
| use |
| |
| |
| |
| |
|) |
| , |
| ods |
| |
| |
| 206 7701 |
| |
| are |
| EREST |
| Rest Rooms 386-7576 |
| |
| omat |
| ound |
| oort |
| |